
# Shawnigan Village


# RAIL TRAIL PROPOSAL

## TRAIL CONCEPT PERSPECTIVES




#### PERSPECTIVE #1

Looking North from Shawnigan Wharf Park towards Elsie Miles Park and the Shawnigan Train Station.



#### **PERSPECTIVE #2**

Looking South from Shawnigan Wharf Park where the trail crosses the railway and continues along the west side of the rail corridor heading south towards Old Mill Park.



#### PERSPECTIVE #3

A typical view south along the trail where a fence likely would be required due to constrained space between the tracks and lake foreshore. Fencing would be for safe separation of rail operations from trail users.



### PERSPECTIVE #4

A typical view north along the trail where a fence is likely not necessary as the trail is aligned with sufficient separation from rail tracks and lakeshore.

