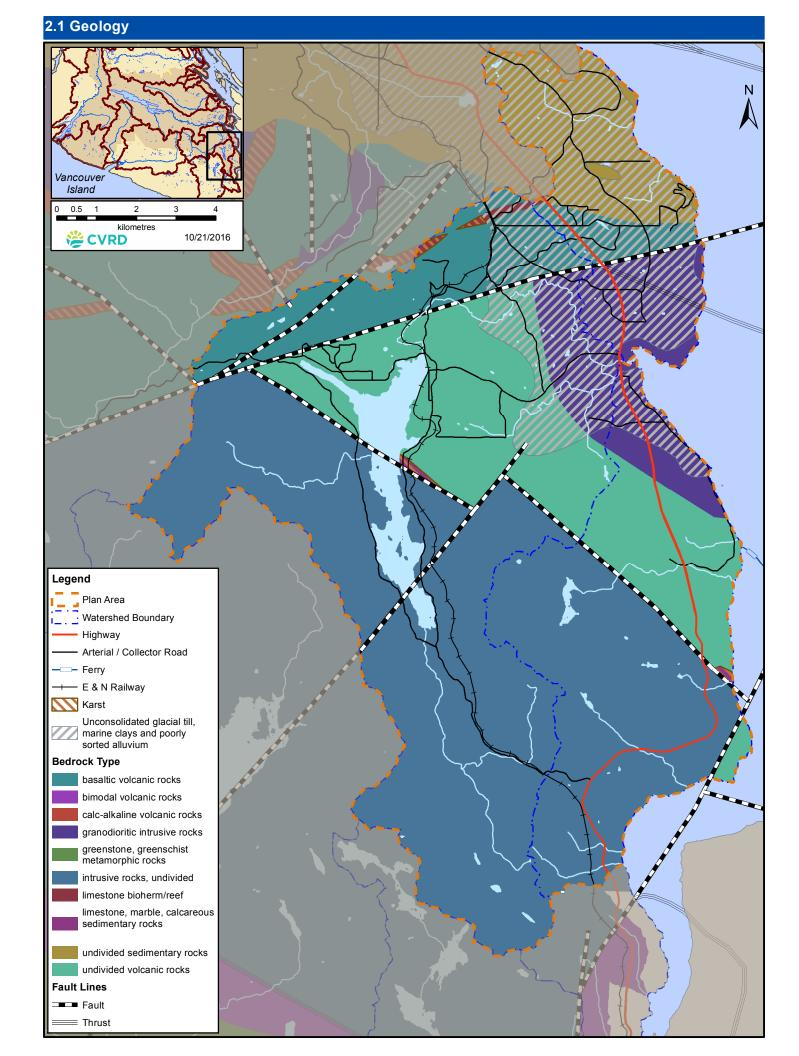
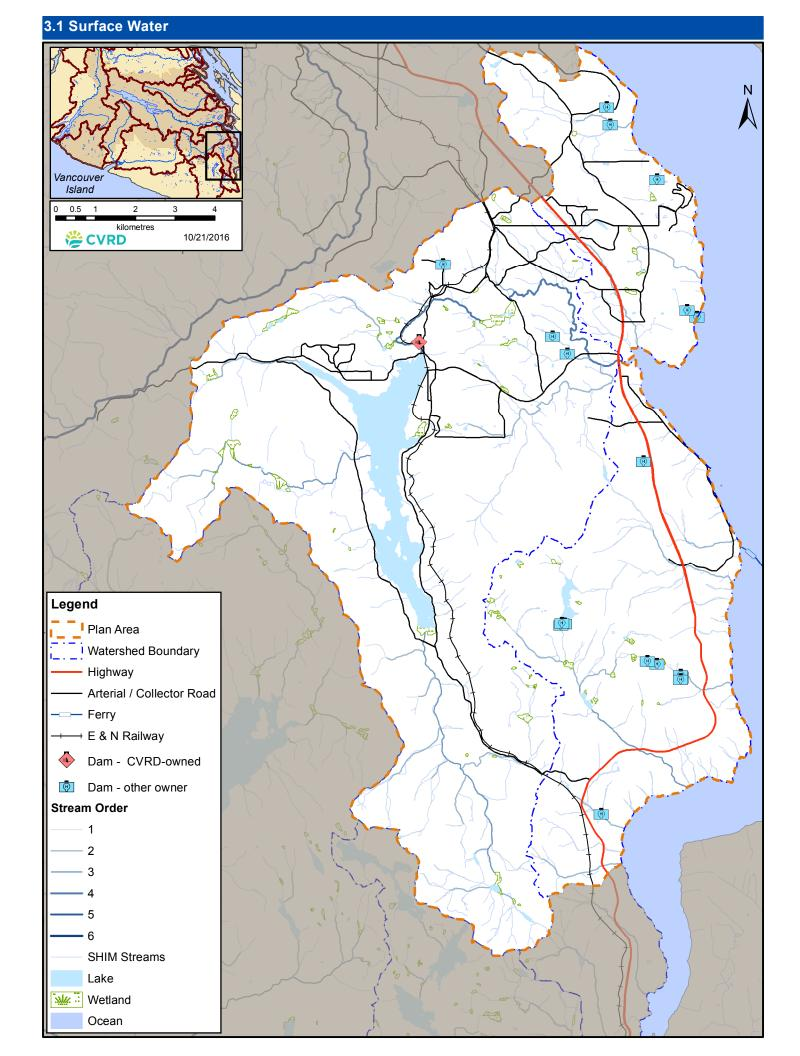


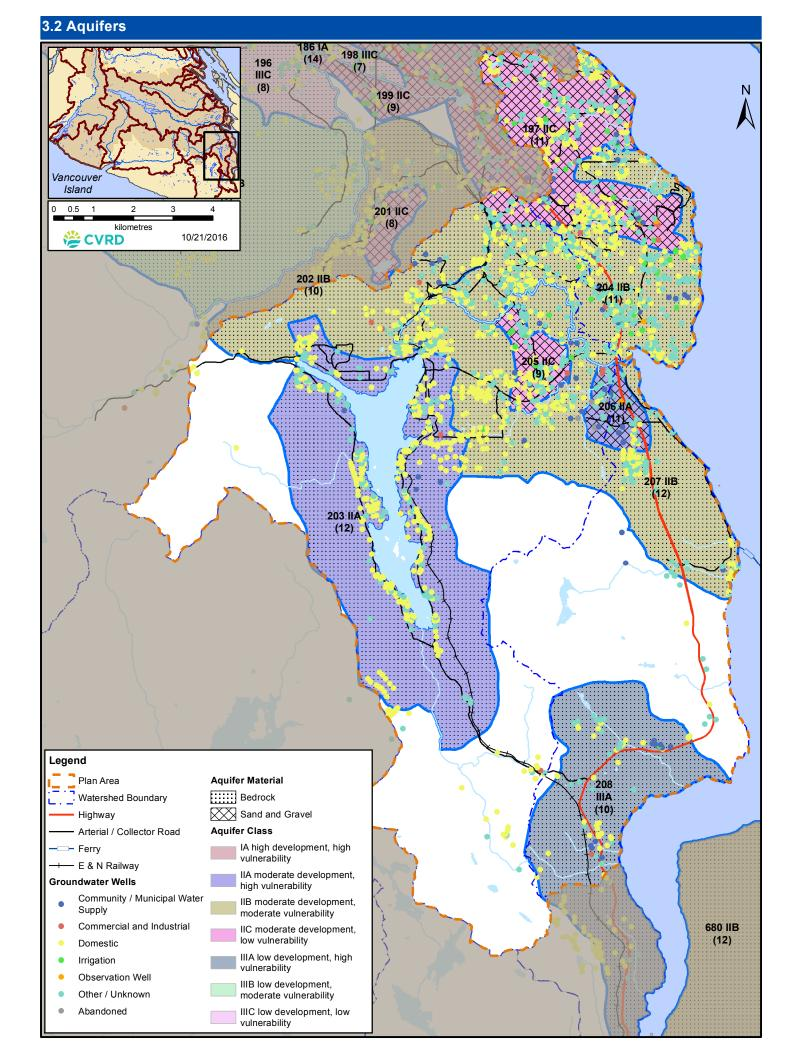
1.3 Topography Vancouver Island Cobble Hill 0 0.5 1 kilometres **CVRD** 10/21/2016 Shawnigan Lake Mill Bay Legend Plan Area Watershed Boundary - Highway - Arterial / Collector Road - Ferry + E & N Railway Contour - Index (100m) Contour - Intermediate (20m) Stream Lake Ocean

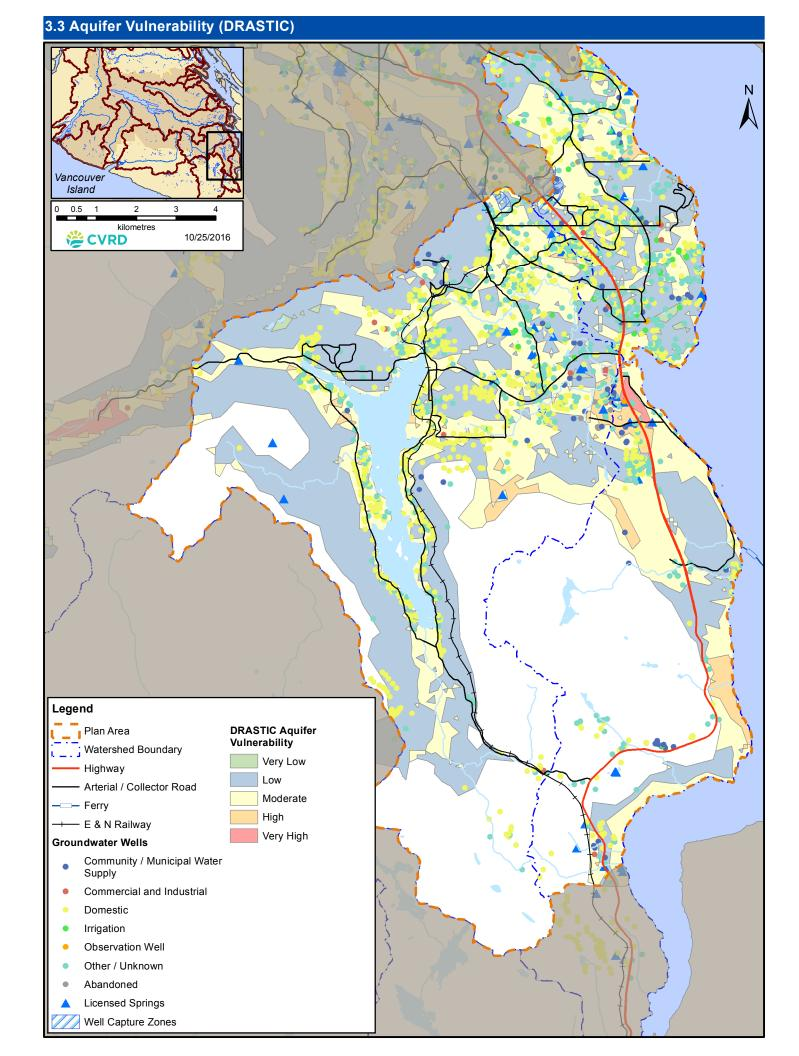


2.2 Soils Vancouver Island 0 0.5 1 kilometres 10/21/2016 CVRD 🍣 Legend Plan Area Watershed Boundary Highway - Arterial / Collector Road - Ferry — E & N Railway Soil Drainage Rapid Rapid to well Well Moderately well to well Moderately well Moderately well; seasonal water table Moderately well to imperfect Imperfect; seasonally perched water table Imperfect; perched water table Poor; seasonally high perched water table Poor; perched water table Poor; high water table Poor; high perched water

Very poor: high water table

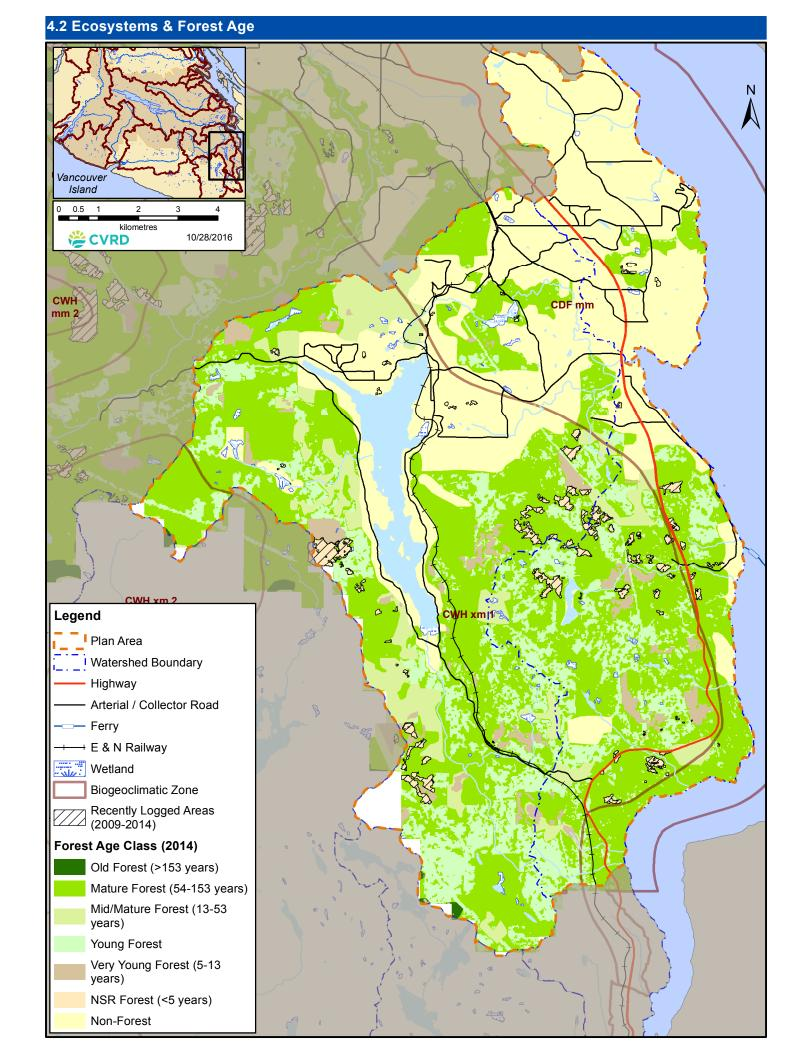




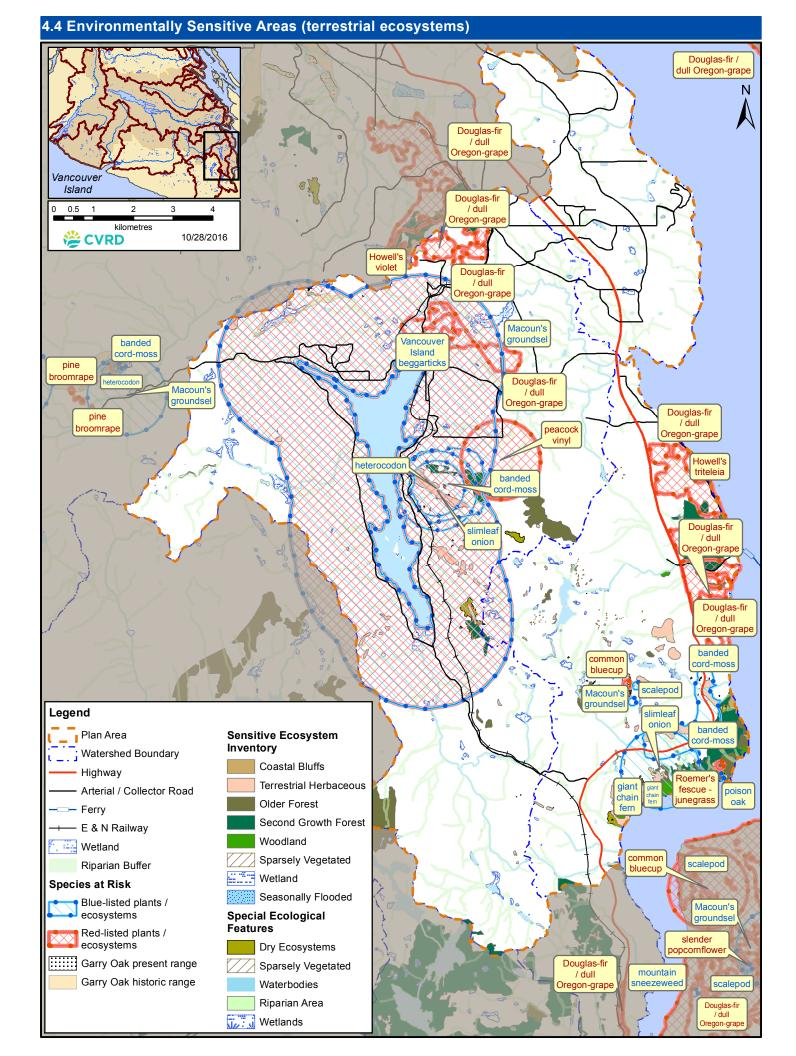


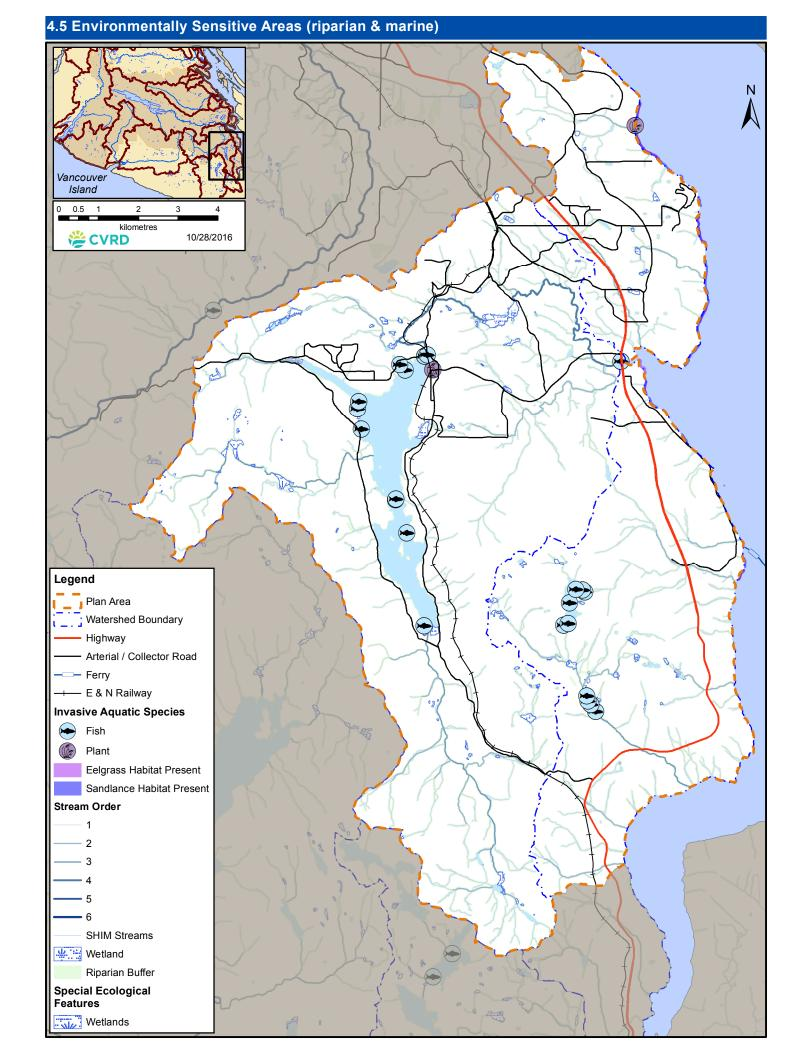
3.4 Groundwater Surface Water Interaction Vancouver Island kilometres CVRD 10/25/2016 Legend Plan Area Watershed Boundary - Highway - Arterial / Collector Road - Ferry → E & N Railway Stream Order 1 2 3 - 5 **-** 6 Groundwater - Surface water Interaction (1m grid) High: 1 Low: 0

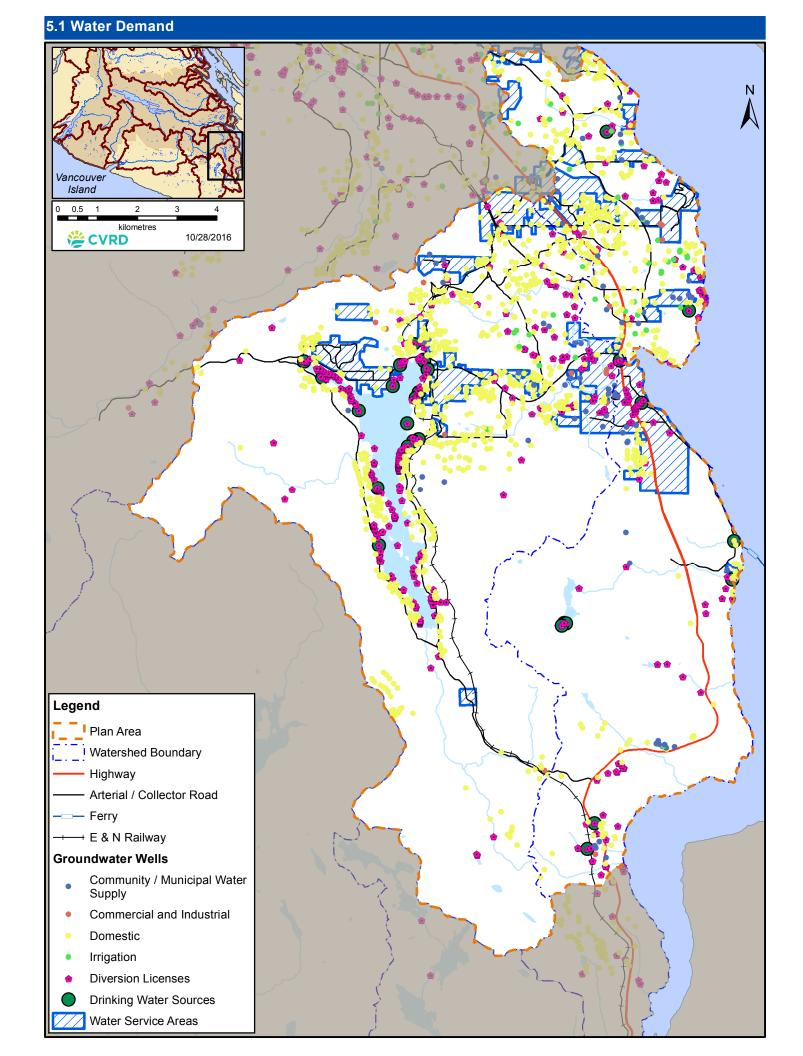
4.1 Biogeoclimatic Zones Vancouver Island 0 0.5 1 kilometres 10/25/2016 **CVRD CWH** CDF mm mm 2 Legend Plan Area Watershed Boundary Highway - Arterial / Collector Road Ferry + E & N Railway Contour - Index (100m) Contour - Intermediate (20m) **Biogeoclimatic Zone** CDFmm - Coastal Douglas-fir, Moist Maritime CWHmm1 - Coastal Western Hemlock, Submontane Moist Maritime CWHmm2 - Coastal Western Hemlock, Montane Moist Maritime CWHxm1 - Coastal Western Hemlock, Eastern Very Dry Maritime CWHxm2 - Coastal Western Hemlock, Western Very Dry Maritime

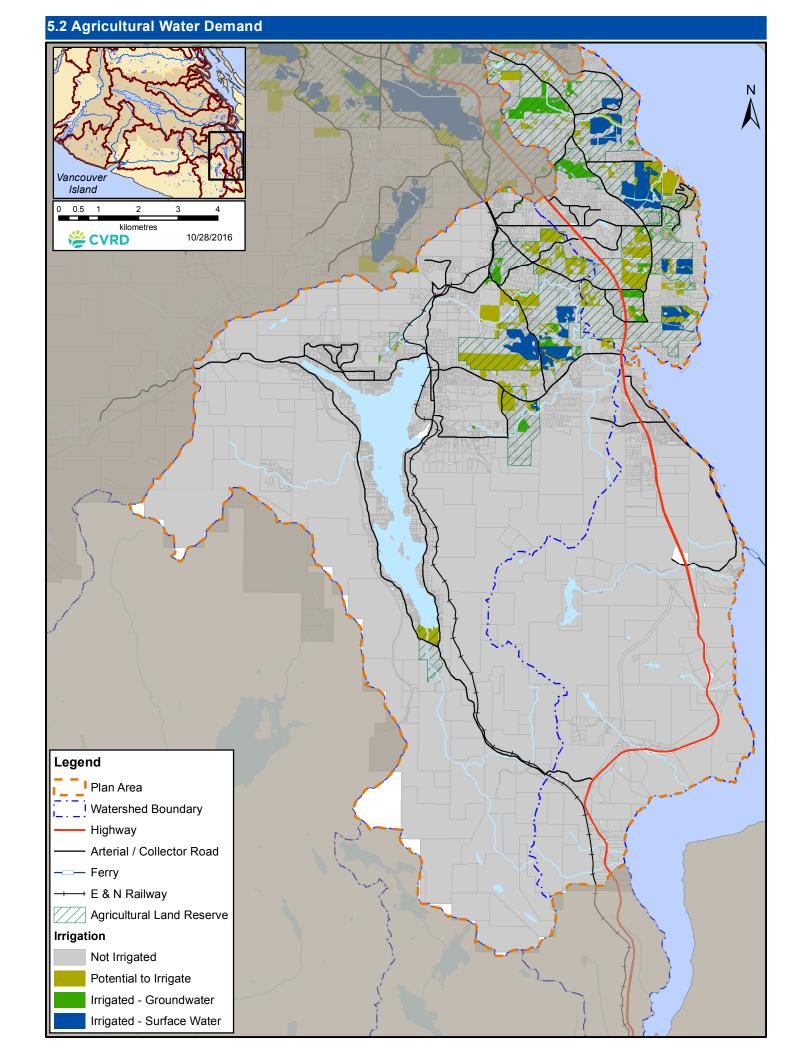


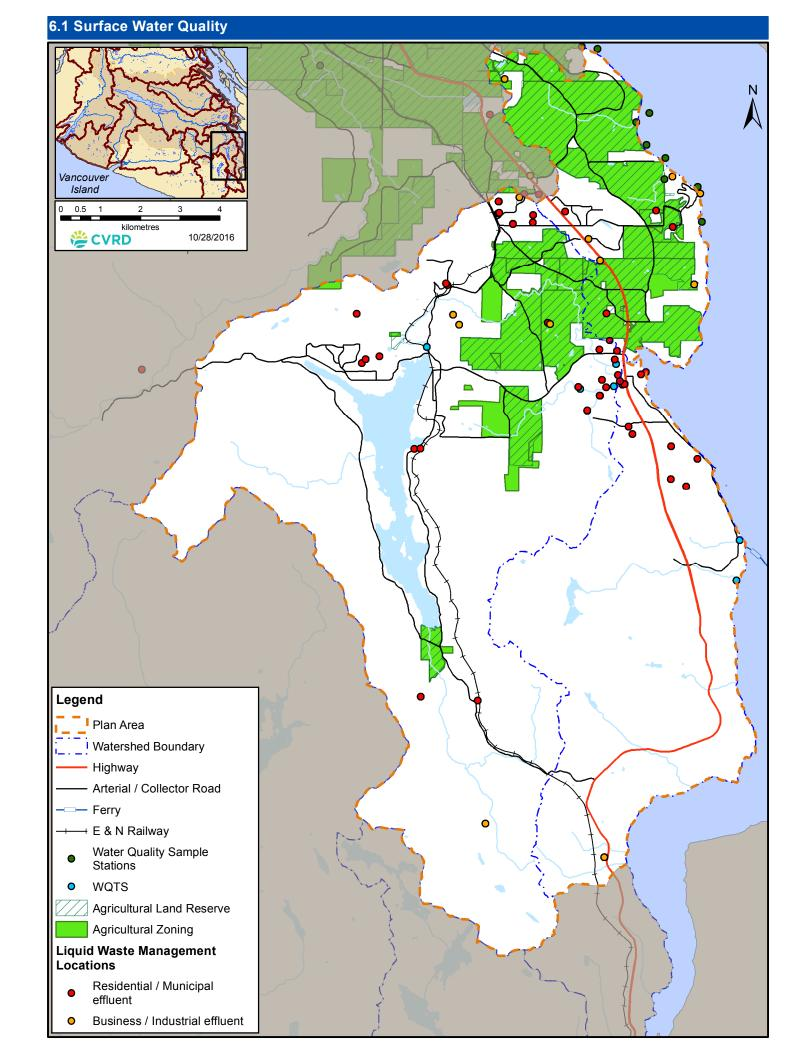
4.3 Environmentally Sensitive Areas (fauna) Vancouver Island 0.5 kilometres Common Ringlet 10/28/2016 insulana subspecies Common Ringlet Dun insulana Skippe subspecies Edwards' Beach Moth Ermine, anguinae subspecies Dun Skipper Northern Redlegged Frog Common Ringlet insulana subspecies Common Ringlet, insulana subspecies Dun Skippe Common Ringlet \bigstar insulana subspecies American Water Shrew, brooksi subspecies insulana Common Ringlet, Dun subspecies Skipper insulana subspecies Marbled Murrelet Common Ringlet insulana Legend subspecies Plan Area Species at Risk Watershed Boundary Blue-listed Animals Highway Red-listed Animals Arterial / Collector Road Ungulate Winter Range Dun **Elk Habitat Suitability** Ferry E & N Railway 1 - Very High Eagle Nest Site 2 - High Heron Nest Site 3 - Moderate **Invasive Species** 4 - Low Knotweed spp. Hydro Transmission Line Western Screech-Natural Gas Transmission Owl, kennicottii Carpet Burweed subspecies Pipe Scotch Broom Propertius Daphne / Spurge Laurel Duskywing Yellow Flag Iris Giant Hogweed

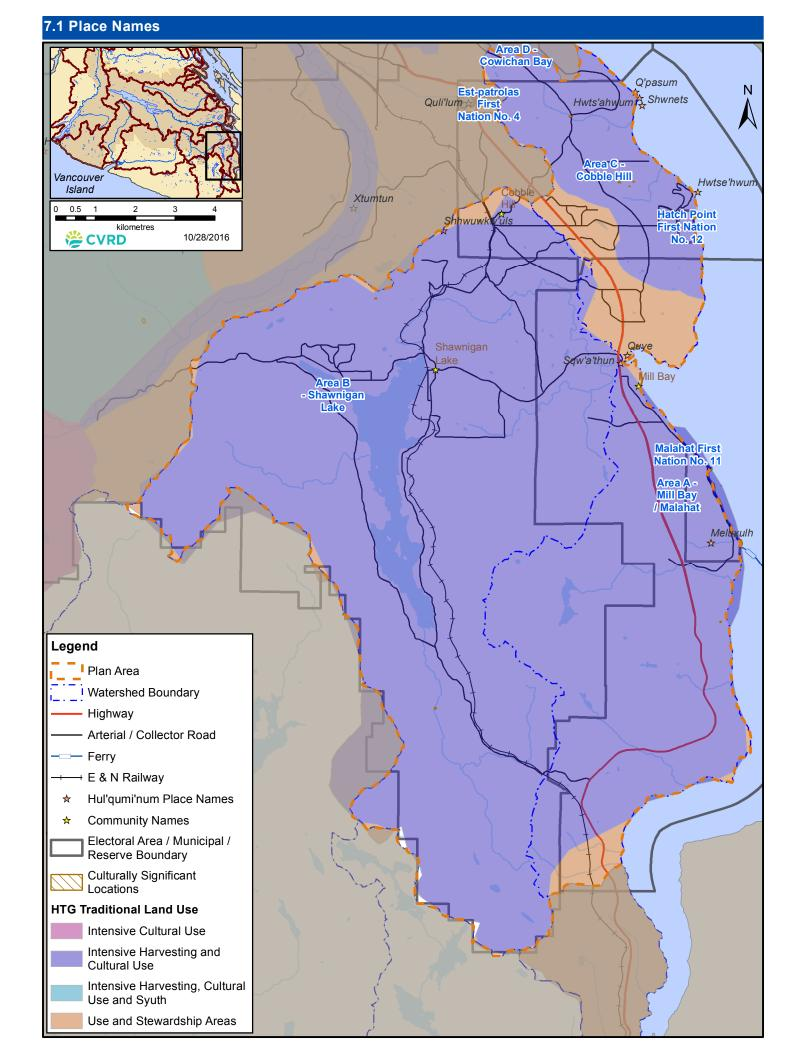


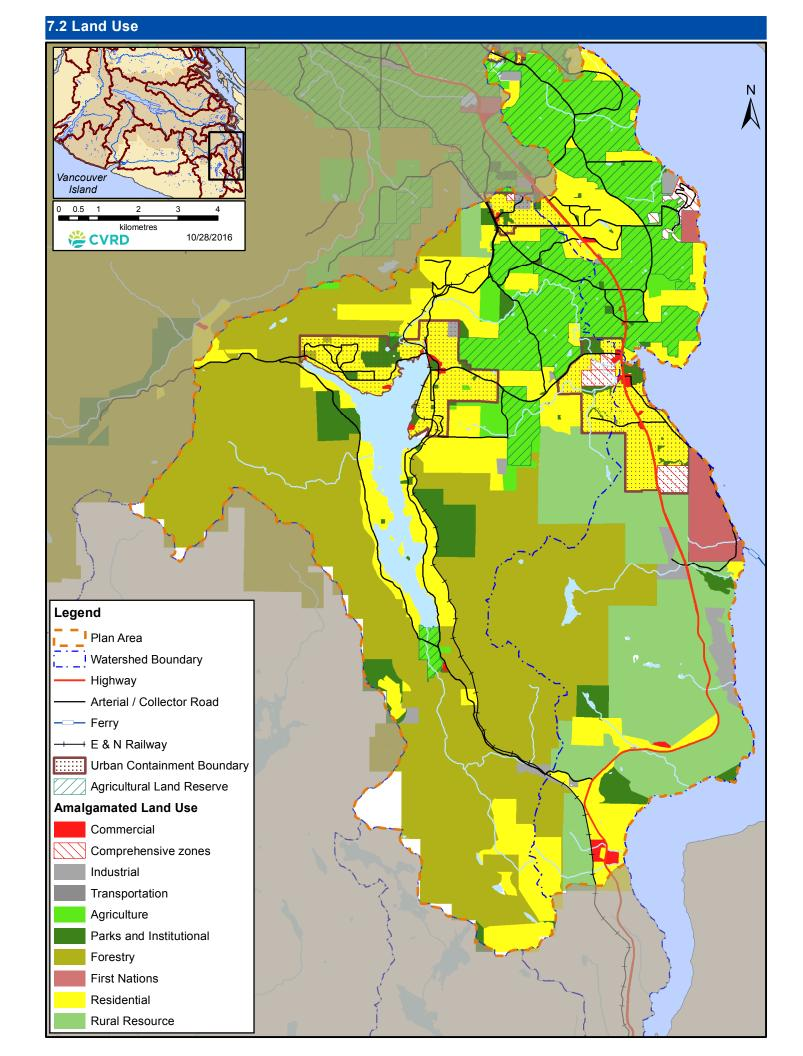












7.3 Agricultural Capability Vancouver Island 0 0.5 kilometres 10/28/2016 **CVRD** Legend Plan Area Watershed Boundary Highway Arterial / Collector Road - Ferry → E & N Railway Urban Containment Boundary Agricultural Land Reserve Agricultural Zoning **Agricultural Capability** 4 - Severe limitations that restrict the range of crops or require special management practices, or both 5 - Very severe limitations that restrict the capability to producing perennial forage crops; improvement practices are feasible 6 - Capable only of producing perennial forage crops; improvement practices are not feasible 7 - No capability for arable culture or permanent pasture

